PLANS FOR

REVISIONS TO THE SITE PLAN

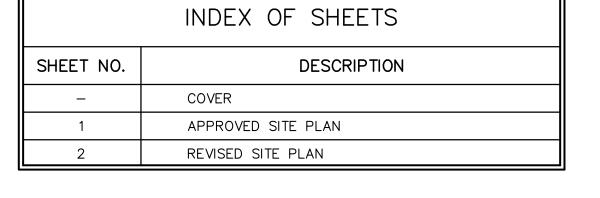
SERVING

FARMINGTON HILLS COMMUNITY

IN THE CITY OF

FARMINGTON, ARKANSAS





FARMICTON

VICINITY MAP

May 23, 2023

BY
ENGINEERING SERVICES INC.



CONSULTING ENGINEERS
SPRINGDALE, ARKANSAS
PHONE: 479-751-8733
FAX: 479-751-8746

WWW.ENGINEERINGSERVICES.COM

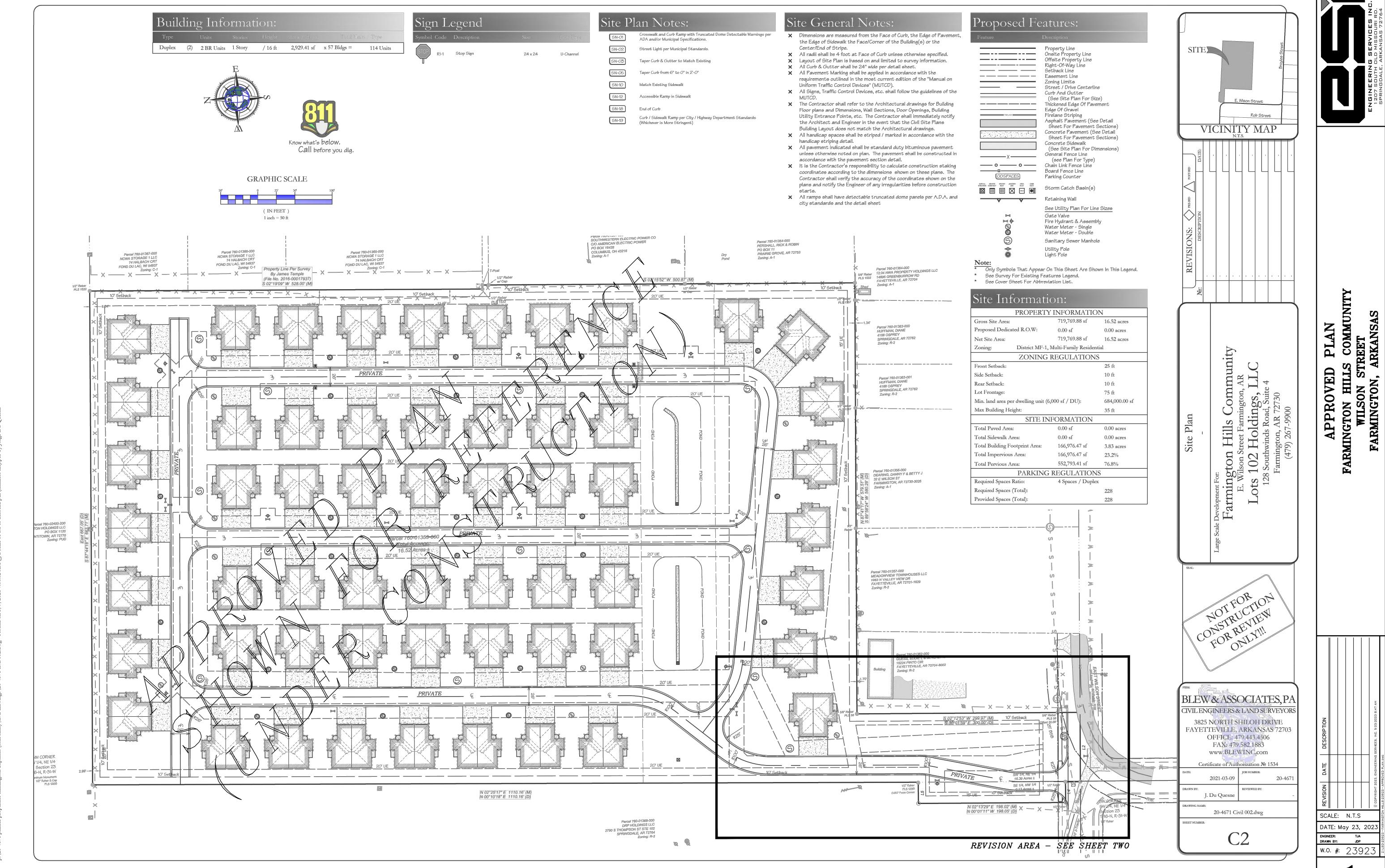
FOR REVIEW ONLY

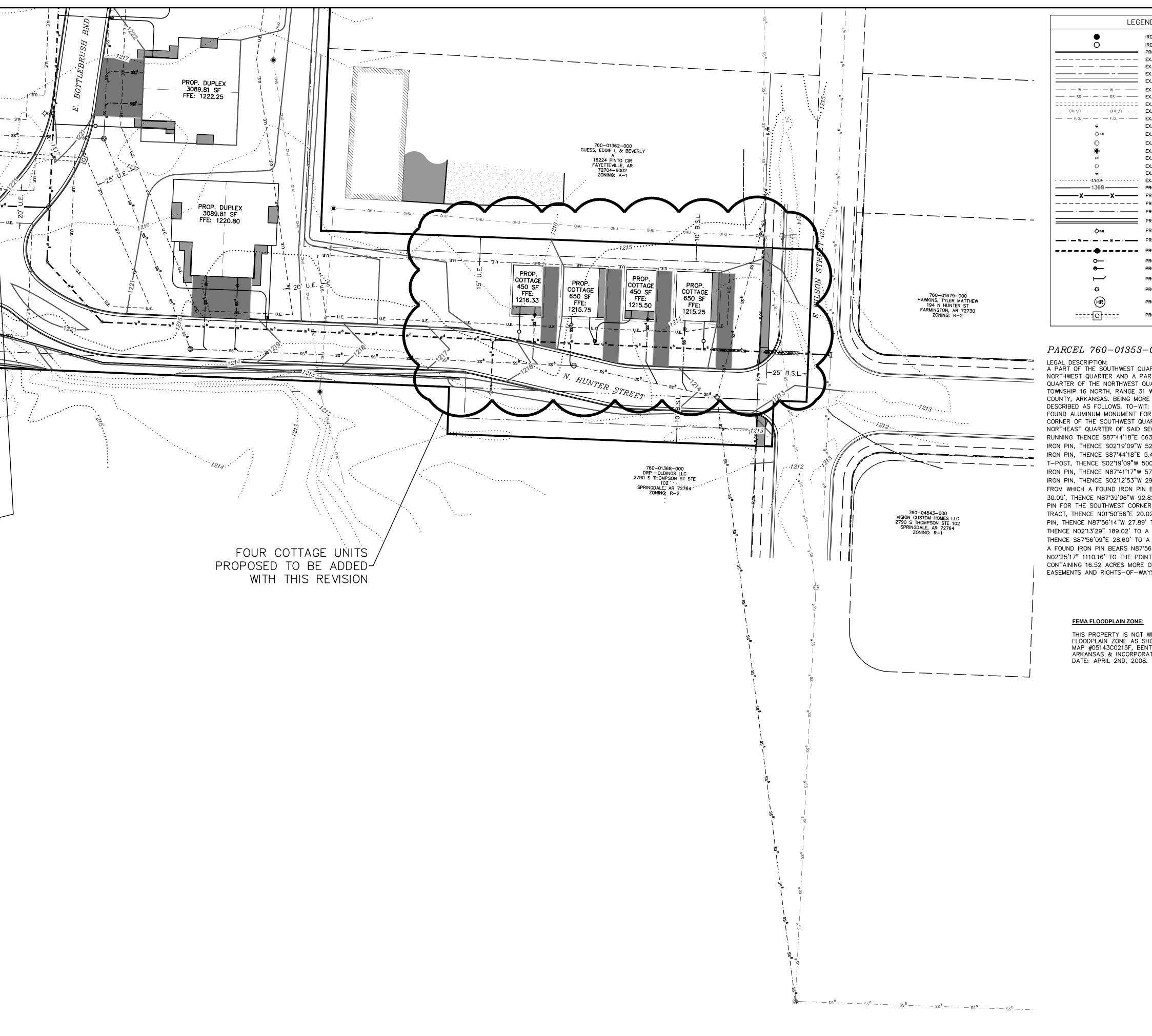
NOT FOR CONSTRUCTION

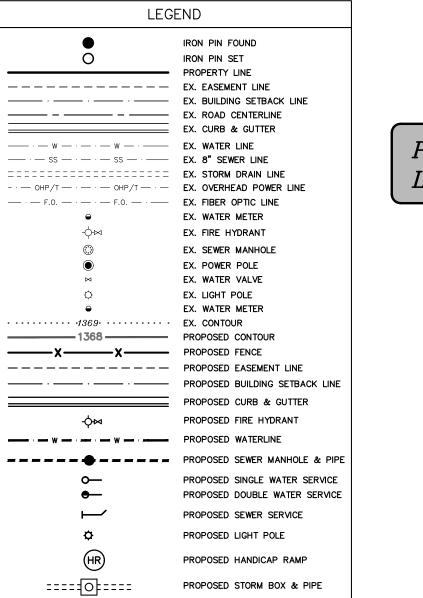
THOMAS J. APPEL, P.E. No. 13828 ENGINEERING SERVICES, INC.

NOTES:

- ALL PAVING AND DRAINAGE CONSTRUCTION MUST COMPLY WITH THE REQUIREMENTS OF THE CITY OF FARMINGTON, ARKANSAS.
- 2. NO CHANGE MAY BE MADE TO THESE APPROVED PLANS WITHOUT PRIOR WRITTEN APPROVAL BY THE CITY OF FARMINGTON.
- 3. REVIEW OF THESE PLANS IS LIMITED TO GENERAL COMPLIANCE WITH CITY CODE AND REGULATIONS AND DOES NOT WARRANT THE ENGINEER'S DESIGN OR RELIEVE THE DEVELOPER OF ANY REQUIREMENTS, EVEN OF ERRORS, OMISSIONS, OR ANY INADEQUACIES ARE DISCOVERED AFTER PLAN APPROVAL. THE CITY'S REQUIREMENTS SHALL GOVERN OVER ANY CONDITIONS DETERMINED IN THE FIELD WHICH REQUIRE CHANGES SHALL BE SUBJECT TO FURTHER REVIEW AND CORRECTIVE ACTION.
- 4. ALL WATER & SEWER CONSTRUCTION MUST COMPLY WITH THE SPECIFICATION REQUIREMENTS FOR THE CONSTRUCTION OF WATER FACILITIES OF THE CITY OF FAYETTEVILLE UTILITIES DEPARTMENT.







PARCEL 760-01353-000:

A PART OF THE SOUTHWEST QUARTER OF THE NORTHWEST QUARTER AND A PART OF THE SOUTHEAST QUARTER OF THE NORTHWEST QUARTER OF SECTION 23, TOWNSHIP 16 NORTH, RANGE 31 WEST, WASHINGTON COUNTY, ARKANSAS. BEING MORE PARTICULARLY DESCRIBED AS FOLLOWS, TO-WIT: BEGINNING AT A FOUND ALUMINUM MONUMENT FOR THE NORTHEAST CORNER OF THE SOUTHWEST QUARTER OF THE NORTHEAST QUARTER OF SAID SECTION 23, AND RUNNING THENCE S87°44'18"E 663.71' TO A FOUND IRON PIN, THENCE S02°19'09"W 528.00' TO A FOUND IRON PIN, THENCE S87°44'18"E 5.40' TO A FOUND T-POST, THENCE S02°19'09"W 500.87' TO A FOUND IRON PIN, THENCE N87°41'17"W 579.51' TO A FOUND IRON PIN, THENCE S0212'53"W 299.97' TO A POINT, FROM WHICH A FOUND IRON PIN BEARS NO2°12'53"E 30.09', THENCE N87°39'06"W 92.82' TO A FOUND IRON PIN FOR THE SOUTHWEST CORNER OF SAID FORTY ACRE TRACT, THENCE NO1°50'56"E 20.02' TO A FOUND IRON PIN, THENCE N87°56'14"W 27.89' TO A FOUND IRON PIN, THENCE NO2'13'29" 189.02' TO A SET IRON PIN, THENCE S87°56'09"E 28.60' TO A POINT, FROM WHICH A FOUND IRON PIN BEARS N87°56'09"W 0.60', THENCE N02°25'17" 1110.16' TO THE POINT OF BEGINNING, CONTAINING 16.52 ACRES MORE OR LESS. SUBJECT TO EASEMENTS AND RIGHTS-OF-WAYS OF RECORD.

FEMA FLOODPLAIN ZONE:

THIS PROPERTY IS NOT WITHIN A 100 YEAR FLOODPLAIN ZONE AS SHOWN ON THE F.I.R.M. MAP #05143C0215F, BENTON COUNTY, ARKANSAS & INCORPORATED AREAS. EFFECTIVE



LOTS 102 HOLDING LLC P.O. BOX 1527

ENGINEER/SURVEYOR:

PROPOSED USE:

ENGINEERING SERVICES, INC. 1207 S. OLD MISSOURI ROAD

(479) 267-9900

P.O. BOX 282 SPRINGDALE, AR 72762 (479) 751-8733

DUPLEXES & COTTAGES

FARMINGTON, AR 72730

NET SITE AREA: 16.52 ACRES **GROSS SITE AREA:** 16.52 ACRES

MF-1 (MULTI-FAMILY RESIDENTIAL) ZONING:

FRONT: 25 FT SETBACKS: SIDE: 10 FT REAR: 10 FT

4 SPACES/DUPLEX **PARKING REQUIRED:**

> 1 SPACE/BEDROOM (COTTAGE) 57 DUPLEXES * 4 SPACES = 228 SPACES

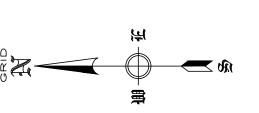
6 BEDROOMS * 1 SPACE = 6 SPACES 234 PARKING SPACES REQUIRED

234 PARKING SPACES PARKING PROVIDED:

NOTES:

1) ALL PARKING LOT DIMENSIONS ARE TO FACE OF CURB UNLESS

- OTHERWISE NOTED (EXAMPLE: 15'BC) AS TO BACK OF CURB. 2) A.D.A. ACCESSIBLE RAMPS TO HAVE A MAXIMUM INCLINATION RATIO OF
- 12:1. 3) ANY COST OF ADJUSTMENTS, RELOCATION OR DAMAGE OF EXISTING
- UTILITIES WILL BE THE RESPONSIBILITY OF THE OWNERS/DEVELOPERS. 4) MODIFIED CURB REQUIRED AT ALL DRIVES. 5) OUTDOOR STORAGE, TRASH COLLECTION, AND LOADING AREAS MUST BE
- LANDSCAPED, SO THAT THEIR FUNCTIONS ARE FULLY CONTAINED AND OUT OF VIEW OF THE ADJACENT PROPERTY AND THE PUBLIC RIGHT-OF-WAY.
- 6) THE GLOBAL POSITIONING SYSTEM (GPS) AND CONVENTIONAL TERRESTRIAL SURVEYING EQUIPMENT PROVIDED THE RELATIVE POSITIONING FOR THE TOPOGRAPHIC, PLANIMETRIC AND BOUNDARY LOCATIONS SHOWN HEREON.
- 7) THE MAP PROJECTION IS REFERENCED TO THE HORIZONTAL CONTROL DATUM OF NAD83 (NORTH AMERICAN DATUM OF 1983), STATE PLANE COORDINATE SYSTEM, ARKANSAS NORTH ZONE (0301). THE BASIS OF BEARINGS FOR THIS PLAT ARE STATE PLANE GRID BEARING. THE VERTICAL DATUM IS REFERENCED TO THE NORTH AMERICAN VERTICAL DATUM OF 1988 (NAVD88). TWO TEMPORARY BENCHMARKS UTILIZING THIS DATUM ARE SHOWN HEREON.
- 8) ALL DEVELOPMENTS AFTER AUGUST 20, 2007 MUST HAVE UTILITY WIRES, LINES, AND/OR CABLES IN SAID DEVELOPMENTS MUST BE PLACED UNDERGROUND. EXCLUDING 12Kv AND ABOVE.
- 9) FULL DEPTH COMPACTED CLASS 7 BASE MATERIAL IS REQUIRED FOR THE WATER AND SEWER TRENCHES UNDER PRIVATE EXISTING OR PROPOSED DRIVING SURFACES.
- 10) THE OWNER/DEVELOPER SHALL BE RESPONSIBLE FOR THE COST OF ANY REQUIRED ADJUSTMENTS TO THE EXISTING WATER AND SEWER FACILITIES DUE TO SITE GRADING, PAVING, LOT LINE ADJUSTMENTS OR OTHER MATTERS.



GRAPHIC REPRESENTATION ONLY

SCALE 1"= 30'

SCALE: 1"=30' DATE: May 23, 202 | w.o. #: 23923

LSON